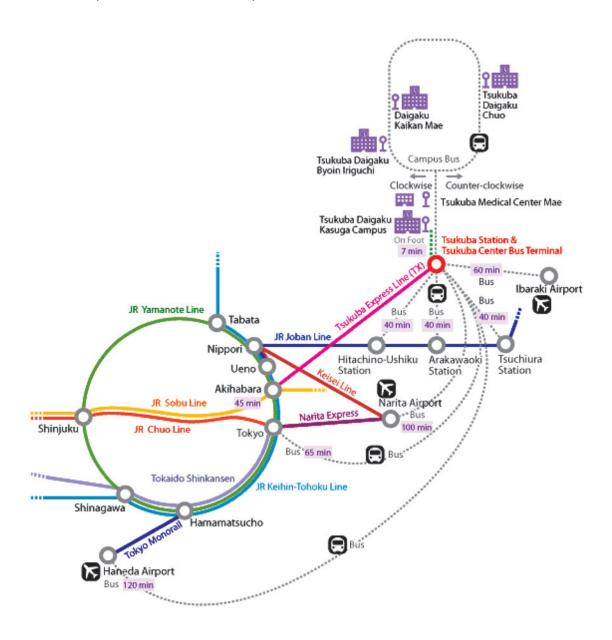
Access to Tsukuba Campus

■ Route Map - Tsukuba Campus



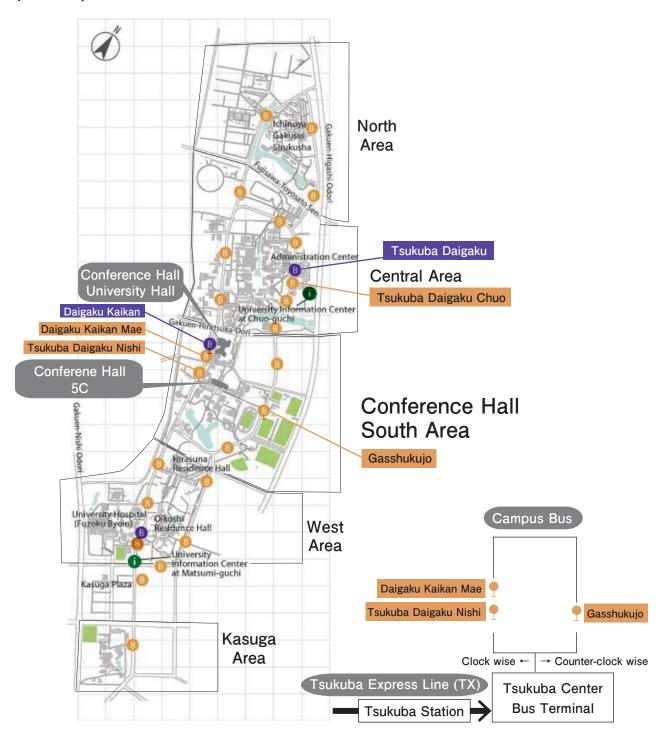
Access to Tsukuba

Transportation	Directions
Tsukuba Express (TX)	· 45 minutes from Akihabara Station to Tsukuba Station by rapid train.
	After getting off at Tsukuba Station, you can take a bus.
	University Loop-line On-campus Bus [Tsukuba Daigaku Junkan Bus]
	(clockwise or counterclockwise)
	To take a bus from Tsukuba Station (Tsukuba Centre), use the University
	Loop-line On-Campus Bus in the clockwise direction and get off at
	"Tsukuba Daigaku Nishi", or take the counter-clockwise direction
	University Loop-line On-Campus Bus and get off at "Gasshukujo".

JR Joban Line	• JR Joban Line + bus or taxi
SK SOBAIT EITE	· Hitachinoushiku Station
	40-50 minutes from the east exit by bus bound for "Tsukuba Daigaku
	Chuo"
	20-25 minutes from the east exit by taxi
	· Arakawaoki Station
	30-40 minutes from the west exit by bus bound for "Tsukuba Daigaku
	Chuo"
	20-25 minutes from the west exit by taxi
	Tsuchiura Station
	35-40 minutes from the west exit by bus bound for "Tsukuba Daigaku
	Chuo"
	15-20 minutes from the west exit by taxi
Highway Express Bus	About 75 minutes from Tokyo Station Yaesu South Exit by bus bound
from Tokyo Station	for "Tsukuba Daigaku"
Airport bus	• Narita Airport (To Tsuchiura / Tsukuba: Airport bus (NATT'S) + bus)
	About 100 minutes from Narita Airport by bus bound for "Tsukuba
	Center". Take a bus at the bus stop No.8 in the Terminal 1 or at the
	bus stop No.10 in the Terminal 2.
	Haneda Airport (To Tsukuba Center: Airport bus + bus)
	About 120 minutes from Haneda Airport by bus bound for "Tsukuba
	Center". Take a bus at the bus stop No.6 in the International
	Terminal or at the bus stop No.13 in the Terminal 1 or 2.
	· Ibaraki Airport (To Tsukuba Center: Airport bus + bus)
	About 60 minutes from Ibaraki Airport by bus bound for "Tsukuba
	· · · ·
By car	Center". • Driving directions from Joban Expressway
7 33	Drive to the Sakura Tsuchiura Interchange Exit, Turn left to Tsukuba
	Direction
	→ Turn right at Sasagi Intersection
	→ Drive further north on the Prefectural Highway 55 (Higashi Odori
	(East Avenue))
	→ Turn left at the Shibasaki intersection (Prefectural Road "Tsuchiura
	Sakai Line")
	→ Turn left at the first traffic light. Go straight ahead and the car
	park is on the left side next to the baseball ground.
	Driving directions from Route 6
	Drive north on the Prefectural Highway 55 (Higashi Odori (East
	Avenue))
	→ Go straight down Sasagi Intersection
	→ Turn left at the Shibasaki intersection (Prefectural Road "Tsuchiura
	Sakai Line")
	→ Turn left at the first traffic light. Go straight ahead and the car
	park is on the left side next to the baseball ground.
	pair is on the tert side heat to the baseball ground.

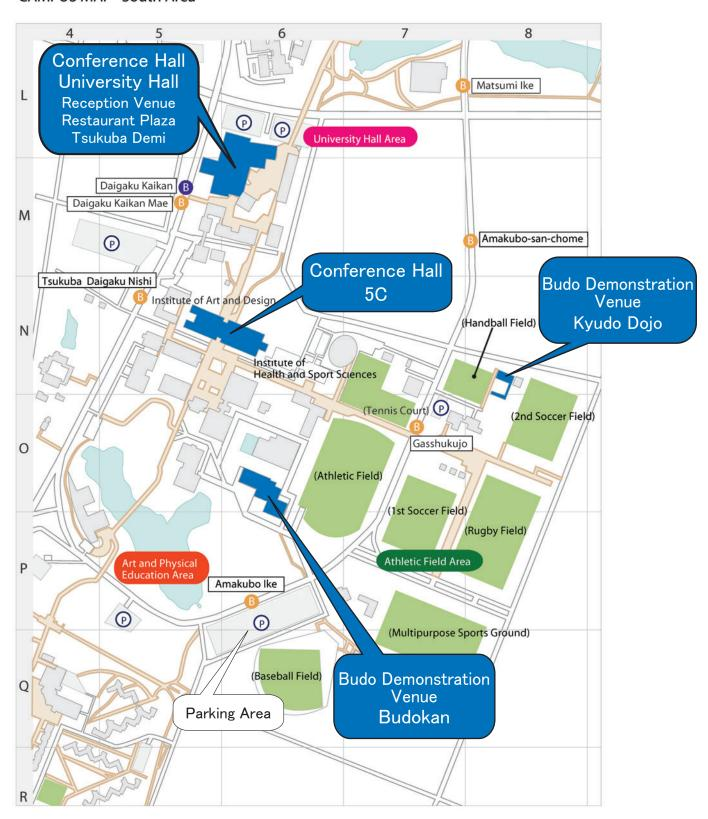
	[Parking lot]
	Please use the car park next to the baseball ground. If the car park is
	full, the attendant will advise you.
	For the duration of the conference, a parking permit is not required.
NIMS Shuttle Bus	• NIMS Shuttle Bus Service Route Extended to Tsukuba Campus

Campus Map



Conference Site Guide Map

CAMPUS MAP South Area



Conference Hall Map

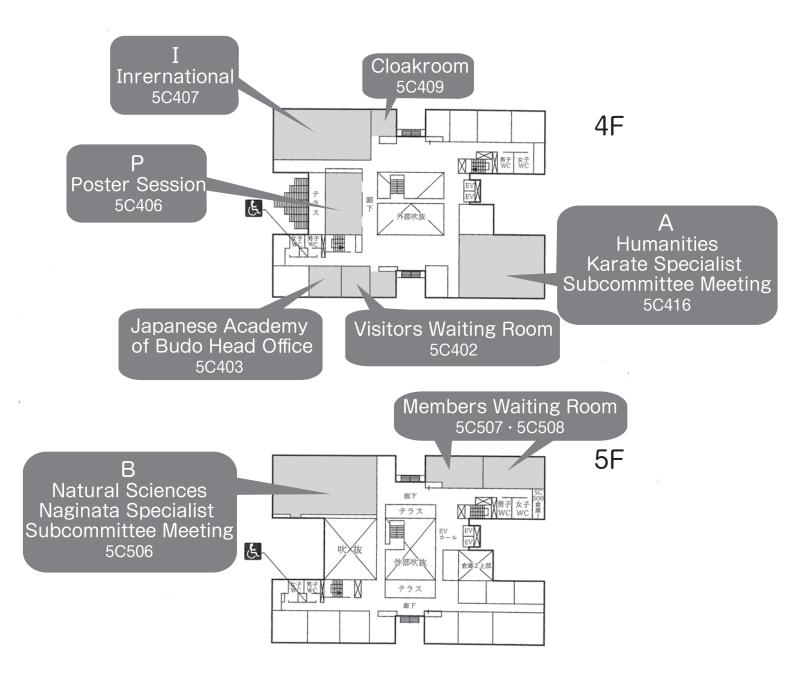
5C



1F X ホール M હ Keynote Lectue Budo Instruction 2F **AGM** 5C216 テラス 中央ホール 男子 WC MIL PS 給湯 テラス

Reception / General Information

BOD Meeting Trustees Meeting 5C213



The following will be held at locations other than the Institute of Health and Sport Sciences building (5C). (Please see the South Area on the Campus Map)

BUDO Demonstration : Budokan, Kyudo Dojo

Symposium: University Hall

Kendo Specialist Subcommittee Meeting: Budokan Kendo Dojo Judo Specialist Subcommittee Meeting: Budokan Judo Dojo

Kyudo Specialist Subcommittee Meeting: Kyudo Dojo

University Hall

